WILTSHIRE POLICE

Road Safety update – Royal Wootton Bassett & Cricklade Area Board

Wednesday 13 March 2024

Keeping Wiltshire Safe

#FATAL5 education





One of the largest forms of distractions is mobile phone use.

It's illegal to use a handheld mobile phone while driving a motor vehicle on the roads in the UK.

Even using a hands-free option can incur penalties if your driving is deemed to be dangerous.

The police have the right to stop you if they think you're distracted and not in control of your vehicle, and you can be prosecuted.

You can use a hand-held phone when:

- you're safely parked and engine off
- you need to call 999 or 112 in an emergency and it's unsafe or impractical to stop
- you're making a contactless payment in a vehicle that is not moving, for example at a drive-through restaurant
- you're using the device to park your vehicle remotely

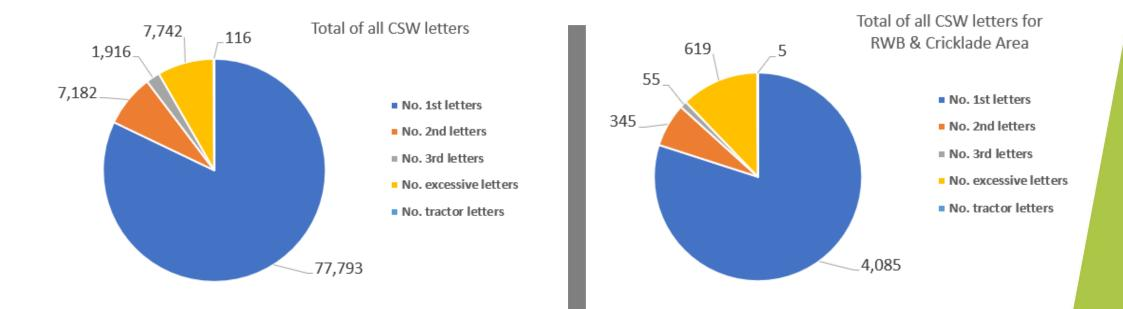


Community Road Safety Team; what we do



• CSW - RWB & Cricklade area - Data since July 2020 to 28 February 2024

	No. 1st	No. 2nd	No. 3rd	No. excessive	No. tractor	Total	No. of	Average
Team	letters	letters	letters	letters	letters	letters	watches	speeders %
Cricklade	2743	266	47	537	1	3594	196	10.8%
Lyneham	1280	73	6	79	4	1442	121	2.0%
Purton	62	6	2	3	() 73	7	1.5%
Grand Total	4085	345	55	619	Ľ	5 5109	324	4.8%



Traffic surveys RWB & Cricklade since October 2020 to January 2024



		Survey start	85th	
Title	Result 🛛 💌	date 🏾	Speed lin 🔻	percentile 💌
Broad Hinton - B4041 High Street	No further action	11/09/2023	30	31.8
Broad Town - 33 Broad Town Rd	Speed education	13/11/2023	30	37.5
Bushton - Unnamed road	No further action	10/01/2022	40	38.45
Bushton - Withy Bed	No further action	10/01/2022	40	44.36
Bushton - Withy Bed (South)	No further action	10/01/2022	40	39.11
Cricklade - Chelworth Road	Police	21/11/2021	30	44
Cricklade - High Street South	Speed education	21/11/2021	20	30.6
Cricklade - Malmesbury Road	Speed education	21/11/2021	30	36.1
Cricklade - Purton Road	No further action	21/11/2021	30	32.6
Cricklade B4553 Purton Road	No further action	12/06/2023	30	32.0
Latton - Gosditch,	No further action	10/12/2020	30	24.8
Latton - Water Eaton	No further action	21/11/2021	60	49.7
Latton C419 The Street	Speed education	12/07/2023	30	38.6
Lydiard Millicent - C16 Stone Lane	No further action	20/09/2023	40	38.0
Lydiard Millicent - C28 Holborn	No further action	11/09/2023	30	30.1
Lydiard Millicent - C28 Lydiard Green	Speed education	11/09/2023	30	37.4
Lydiard Millicent - C28 The Street (east of The Beeches)	Speed education	11/09/2023	30	36.5
Lydiard Millicent - C414 Greatfield (south of Lydiard Gree	Speed education	11/09/2023	30	38.3
Lydiard Millicent - C414 Greatfield Outside Walfins	Speed education	11/09/2023	30	36.0
Lyneham - A3102 The Green	No further action	15/05/2023	30	34.8
Purton - B4553 Cowleaze Ridgeway Farm (east)	No further action	11/09/2023	30	30.4
Purton - B4553 Cowleaze Ridgeway Farm (west)	No further action	11/09/2023	30	28.5
Purton - B4553 Cricklade Road	No further action	19/09/2023	50	48.1
Purton - C34 Church Street	No further action	20/03/2023	30	30
Purton - C34 Manor Hill	No further action	15/05/2023	60	42.7
Purton - C414 Cricklade Road	Speed education	04/02/2023	30	39.4
Purton - C414 Restrop Road	No further action	12/06/2023	30	32.7
Purton - The Fox	Speed education	02/11/2021	30	35.4
Purton - UC Witts Lane	No further action	12/06/2023	30	21.2
Purton UC The Hyde	No further action	12/06/2023	30	17.2
Royal Wootton Bassett	No further action	04/02/2023	30	34.7
Royal Wootton Bassett - 13 Broad Town Rd	No further action	13/11/2023	60	51.4
Royal Wootton Bassett - 25 Broad Town Rd	No further action	13/11/2023	60	47.7
Royal Wootton Bassett A3102 Swindon Road (West)	No further action	04/02/2023	60	35.3
Royal Wootton Bassett - Bath Road	No further action	21/11/2021	30	34.1
Royal Wootton Bassett - Garraways	No further action	04/02/2023	30	21.5
Royal Wootton Bassett - Whitehill Lane	Speed education	13/11/2023	30	36.2
Royal Wootton Bassett A3102 Swindon Road (East)	No further action	04/02/2023	50	49.2
Royal Wootton Bassett C374 Bincknoll Way	No further action	04/02/2023	60	44.5
RWB - Whitehill Lane	No further action	10/01/2022	30	30.91
RWB - Whitehill Lane	No further action	10/01/2022	30	30.91
Tockenham - Tockenham Road C120	No further action	04/02/2023	30	29.8


Wider work recently

Our Roads Policing Unit (RPU) in the last quarter, covering October to December issued over **2071 tickets** to motorists, for numerous road related offences.



Wilts Specialist Ops @WiltsSpecOps · 3d

<u>#RPU</u> sighted this cloned vehicle in Swindon which immediately made off but was located a short distance away abandoned. With the help of <u>#ARG</u> drone unit and <u>@wiltspolicedogs</u>, 3 suspects were located and arrested for offences, including the theft of motor vehicle. <u>#RPU #TEAMWORK</u>



Q4 tls ♡171 III 3.1K □ 1



Q 14 tl 11 ♡ 235 Il 16K Д ±



Wilts Specialist Ops @WiltsSpecOps · 2h ···· #RPU stopped a moped today where checks revealed the rider had no licence or insurance... The moped's owner then turned up in a car to discuss matters with the Police. Checks then revealed no driving licence for the car driver and 2 tyres with cords exposed. #RecoveryFor2Please



Introduction to the Forensic Collision Investigation Unit (FCIU)



What do we do:

Investigation:

- Forensic investigation of all fatal and likely to prove fatal/life changing injury RTC's
- Support the Major Crime Investigation Team at homicide and major crime scenes.

We attend the scene of a fatal RTC to gather and record evidence by assessing and identifying relevant objects, marks and positions using techniques such as Laser Scanning, Vehicle Telematics downloads, Forensic Photography, Tachograph Analysis, CCTV/Dash Cam analysis, measurement of the coefficient of sliding friction of the road surface using accelerometers, Forensic Vehicle Examination and crush damage analysis. Detailed analysis takes place and a detailed Forensic Collision Reconstruction report and 3D model is prepared for any judicial or coronial proceedings.

Support road safety education with partnership working:

- Safe Drive, Safe Alive (DWFRS)
- Drink Drive Roadshows
- Survive the Drive (Military)
- Road Safety events

Support Road Safety change through engineering (In partnership with WC, SBC, National highways etc.)

- Conduct Road Safety Audits, Highway change proposals
- Provision of guidance and requirements for public and private events
- Management of planned events involving the highway





We are a small team of Forensic Collision Investigators and Forensic Vehicle Examiners who deploy 24/7 alongside Roads Policing Teams and are supported by the Vehicle Recovery Team and Traffic Management Office.



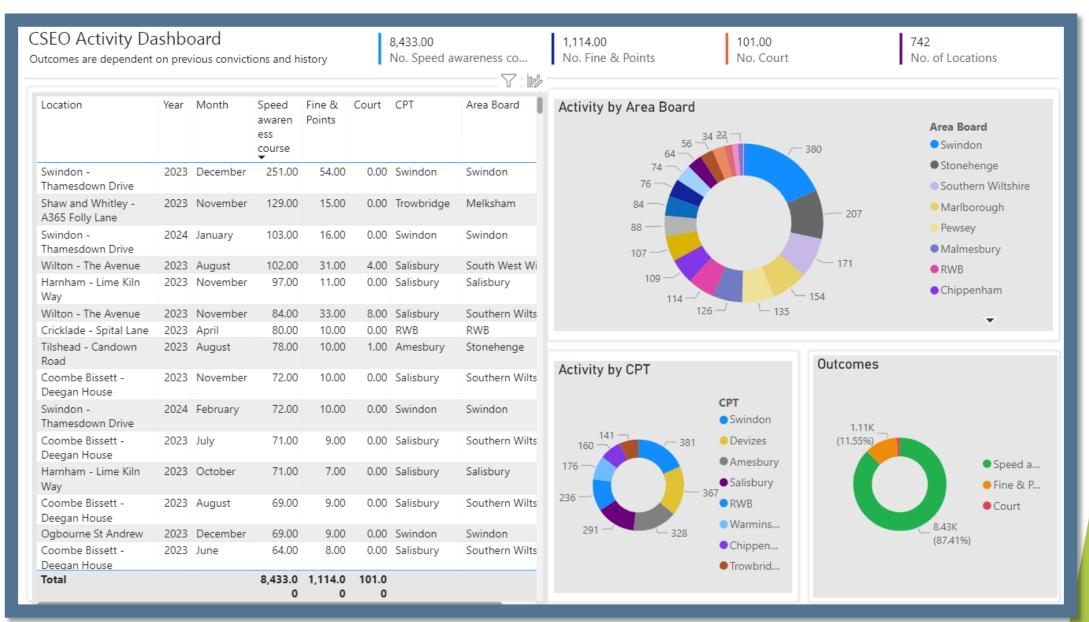


Community Speed Enforcement Officers

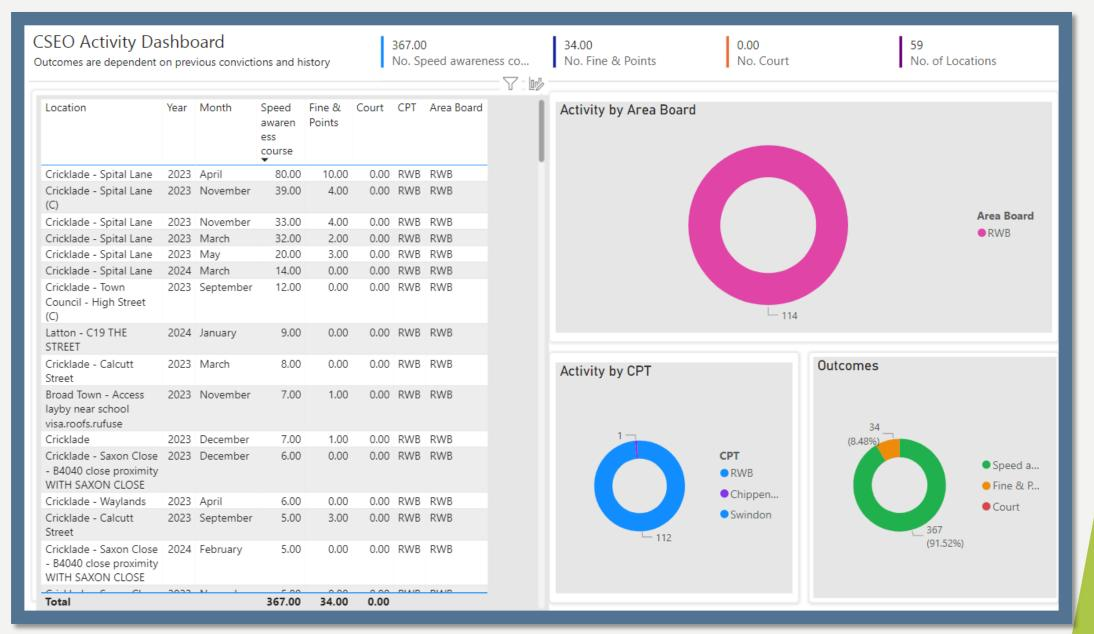




• CSEO – Dashboard – 1 January 2023 to 04 March 2024



• CSEO – RWB & Cricklade Area - 1 January 2023 to 04 March 2024



• Your Force | Your Area | Follow us

For information on Road Safety in Wiltshire visit: <u>Road safety campaign | Wiltshire Police</u>

Road Safety (wiltshire-pcc.gov.uk)

<u>Wootton Bassett Town | Your Area | Wiltshire Police | Wiltshire Police</u> <u>Cricklade and Purton | Your Area | Wiltshire Police | Wiltshire Police</u>



Royal Wootton Bassett & Cricklade Police | Facebook



Wilts Specialist Ops (@WiltsSpecOps) / X (twitter.com)

Wiltshire Specials (@wiltspolicesc) / Twitter